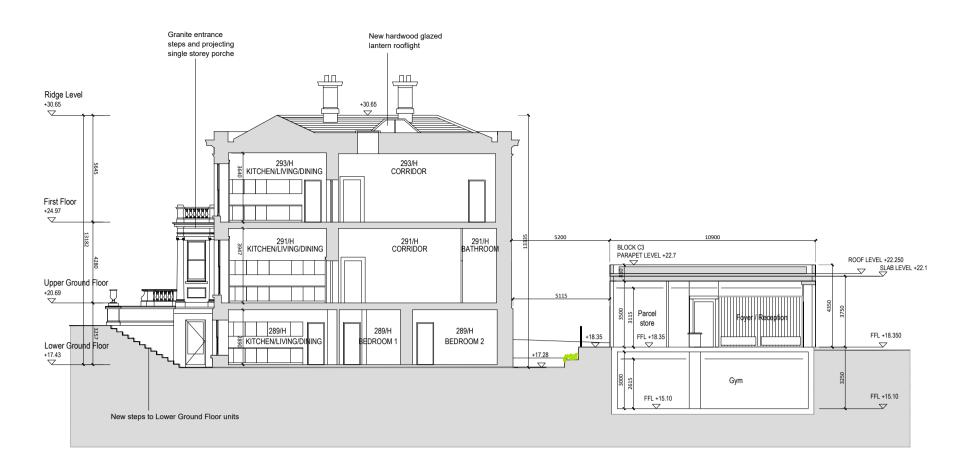
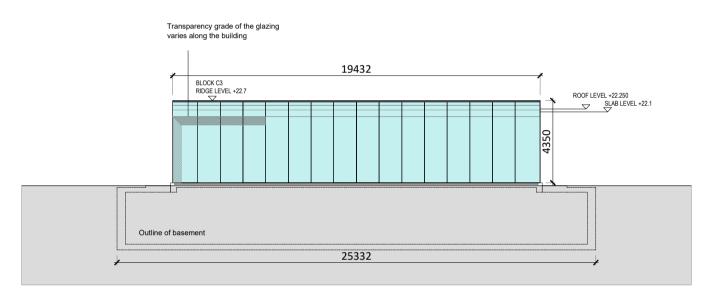


EAST ELEVATION

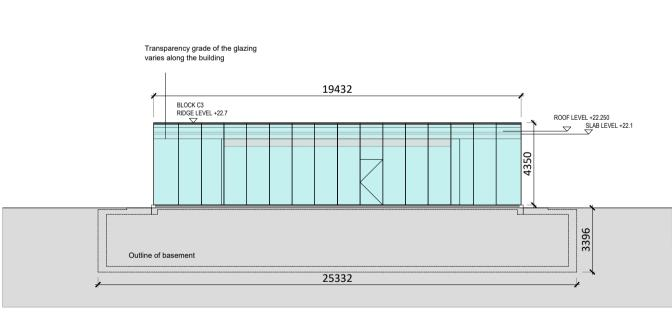




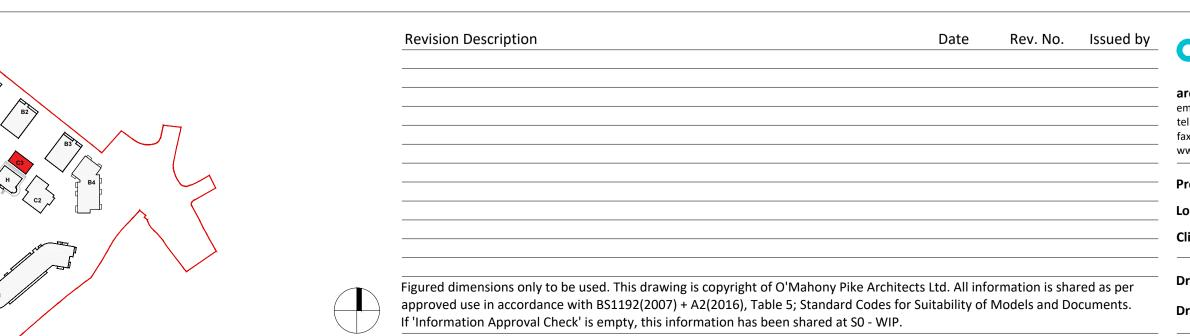
NORTH ELEVATION + BLOCK H



NORTH ELEVATION



SOUTH ELEVATION



Ridge Level

First Floor +24.97

Upper Ground Floo

SECTION 1-1





o mahony pike				Project No.:	1706A	Scale @ A1:	1:200
				Project Lead:	DM	Date Printed:	17.12.2021
architecture urban design email: info@omahonypike.com el: +353 1 202 7400		The Chapel Mount St. Anne's	Cork 26 South Mall Cork City Co. Cork T12 R2RV Ireland	Drawn By:	SP	Current Rev.:	
				Model No.:	1706A-OMP-C3-ZZ-DR-A-1000 Planning		
ax: +353 1 283 0822 ww.omahonypike.com		Milltown, Dublin 6 D06 XN52 Ireland		Purpose:			
ocation:	Proposed SHD Lands at 'St. Teresa's', Temple Hill, Monkstown, Blackrock, Co. Dublin Oval Target Limited						
Drawing Title:	Block C3 - Elevations & Sections						
Drawing No.:	1706A-OMP-C3-ZZ-DR-A-2000						